PLANNING DEVELOPMENT MANAGEMENT COMMITTEE



30 September 2021

Change of use to class 3 (food and drink) with outdoor seating area including alterations to a shop front; re-cladding; installation of doors, rooflights and roof repairs with associated

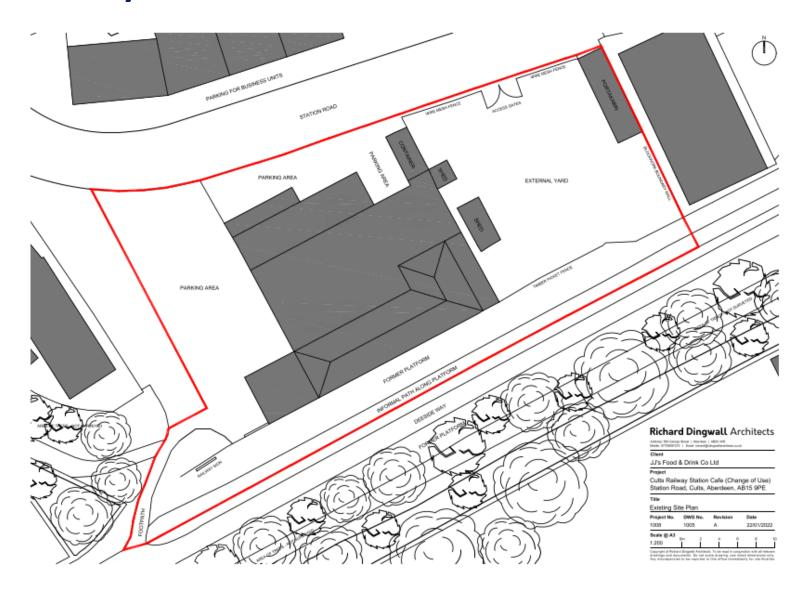
Former Cults Railway Station, Station Road

Detailed Planning Permission 210140/DPP

Site Location



Site Layout Plan



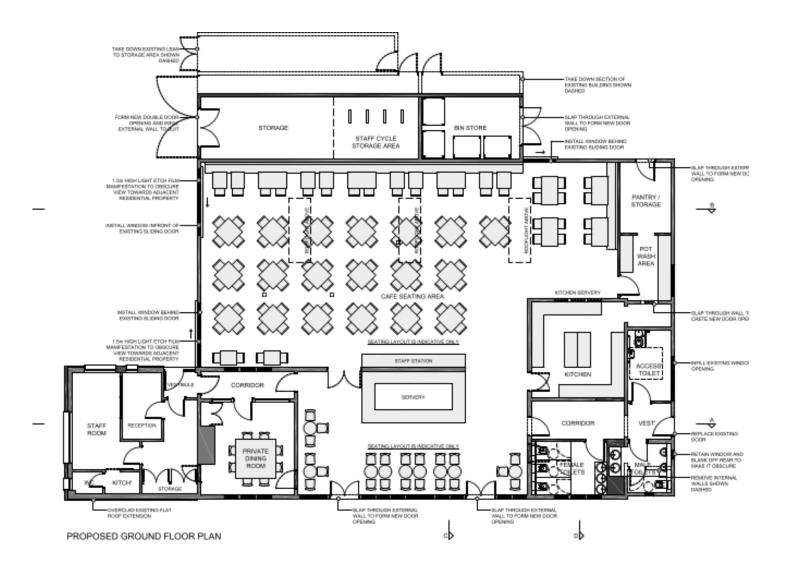
Aerial Photo



Proposed Site Plan



Proposed Floor Plan



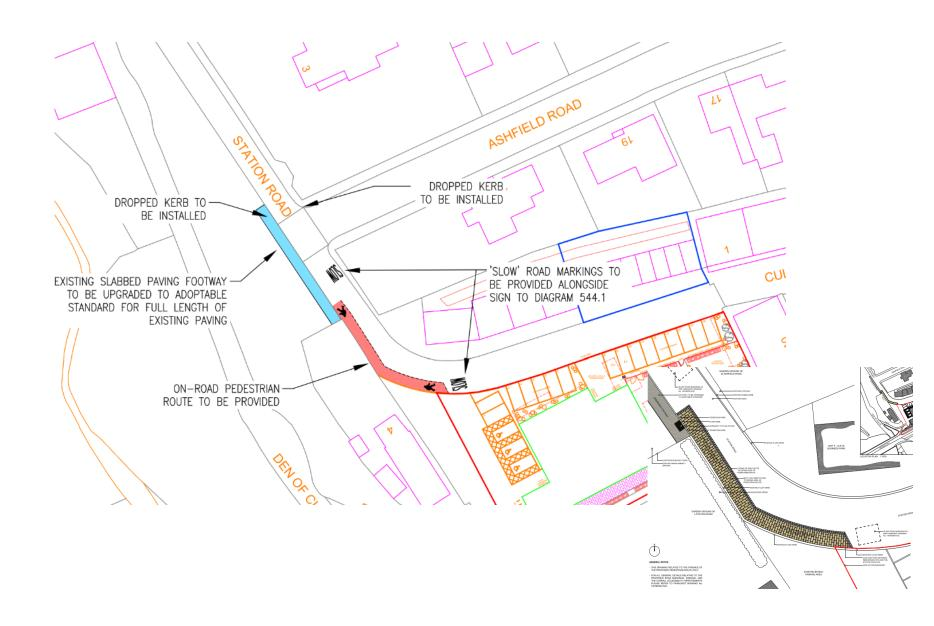
Proposed Elevations



Proposed Landscaping



Proposed Access Improvements



Site Photos (Google Maps – 2008 & 2018)



Site Photo – September 2021



Site Photos – September 2021





Site Photos – September 2021



Site Photos – September 2021



Site Photo – September 2021



Ashfield Road/Station Road







Station Road





Westerton Road/Ashfield Road junction



